Your World, Our World: Resilient Environment and Sustainable Resource Management for All

# Sharing Experiences of How to Include Training of SDG in Education

Dra. Rosario Casanova

casanova@fing.edu.uy

Tnlga. Paula Teperino

paulateperino98@gmail.com

May 2024





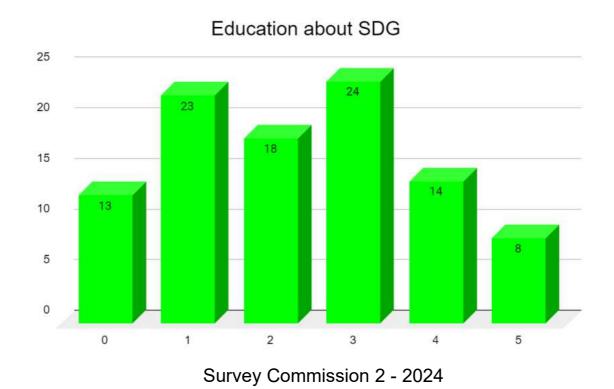




Accra, Ghana for All

Your World, Our World: and Sustainable Resource Management

#### Why is necessary to include this thematic in professional education?











How much do we know about the SDGs?

How can we be part of building a new future?

How can we contribute from our profession?









Your World, Our World: and Sustainable Resource Management

Do the students know about SDGs?

17 Objectives - 169 Goals - 230 Indicators

One approach is using geographic indicators.











## Accra, Ghana for All

Your World, Our World: Resource Management















### For students of Land Surveying **Engineering and Tech. Cartography:**

Research Module: FOCUS ON INDICATORS









## Accra, Ghana for All

Your World, Our World: Resource Management







https://www.fing.edu.uy/













#### THE PROPOSAL:

Introduce students to the world of the SDGs so that they can identify their contribution.

**RESPONDING SOME QUESTIONS:** 

Are they being measured in Uruguay? How are they being measured? Could this measurement be improved?









#### **Educational objectives**

- To give students a closer understanding of the SDGs;
- Introduce students to **research methodologies**;
- To promote a critical spirit in the approach to analysis;
- Encourage the development of proactive processes to measure geographical indicators;
- Encourage interdisciplinary work;
- Introduce students to: writing scientific articles and dissemination of projects
- Recognize that our profession HAS THE KNOWLEDGE TO CONTRIBUTE TO THE SDGs







Your World, Our World:

Resource Management



## Accra, Ghana Resou for All

Your World, Our World: and Sustainable Resource Management

#### Formulate the research question

#### Pregunta de investigación



¿Qué grado de desarrollo presenta la medición de indicadores geográficos para el seguimiento de los Objetivos de Desarrollo Sostenible en **Uruguay?** 











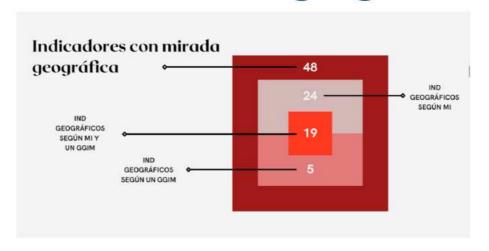




Your World, Our World: and Sustainable Resource Management

#### Identify the geographical indicators

#### Identificar indicadores geográficos



Marco de indicadores mundiales para los ODS

https://unstats.un.org/sdgs/indicators/Global%20Indicator%20Framework A.RES.71.313%20Annex.Spanish.pdf















Your World, Our World: and Sustainable Resource Management

#### Understand the meaning of one indicator

Goal 11: Make cities and human settlements inclusive, safe, resilient and sustainable.

Target 11.1: By 2030, ensure access for all to adequate, safe and affordable housing and basic services and upgrade slums. Indicator

11.1.1: Proportion of urban population iving in slums, informal settlements or nadequate housing.

What does each of them mean??









Accra, Ghana for All

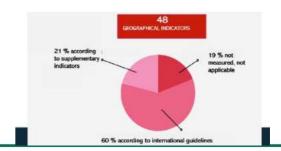
Your World, Our World: Resource Management

#### **ACTIVITIES RELATED TO EACH INDICATOR:**

- Study of the state of the art on the measurement of these indicators in Uruguay, using national reports.
- Study of the state of the art on the application of the different methodological guides existing at the international level.
- Primary identification of strengths and weaknesses in the measurement of these indicators in our country.



N° de Indicadae	¿Es aplicable a Umgnoy?	¿Existe una guis internacional?	¿Se está midiendo de erusedo a la guía internacional?	Si NO se mide ignal, ¿Existe un indicador suplementario?
533	.51	64	No	Si
1.4.1	N.	9	No	Si
1.42	.51	56	No	No
131	340	8.	No	51
233	. 81	- %	No	Si
2.4.1	Si	N.	No.	51
3.9.1	54	Si	No	No.
3.9.2	Si.	- 54	No	No















Now, understand the indicator and how it is being measured THEN...

analyse the possibilities to use known geomatics tools to measure them

Do you need more data?

Is that data available?

If not, how can we get it?

Which is the best procedure to capture it?









#### **Final comments**

- Highlight the role of surveying in the process of achieving the SDGs.
- Highlight the participation of the Engineer Surveyor in multidisciplinary activities for the construction of the desired development.
- Encourage the inclusion of these discussions in the academic and professional agenda.









### THANKS TO ALL!

**QUESTIONS?** 

Dra. Rosario Casanova casanova@fing.edu.uy

May 2024









Accra, Ghana for All

Your World, Our World: Resource Management



#### SDG's Task Force

Serving Society for the Benefit of People and Planet













































