

22-05-24





Firas Fahoum

- Mapping & Geo-Information Engineer
- Certified Land Surveyor, MOI
- CTO Galilee Surveyors Ltd
- Geo location consultant in various construction sites
- Experienced GIS-BIM integration advocate
- contributor for many Geospatial world communities



- Challenges in planning city scale mapping
- VRS networks and their use
- Alternatives and uses
- Challenges during execution
- Accuracies & results
- Costs & alternatives
- About Smart cities and key factors
- Geo spatial data in Smart cities
- Longevity of relevance of data
- Key Takeaways
- Conclusion and takeaway

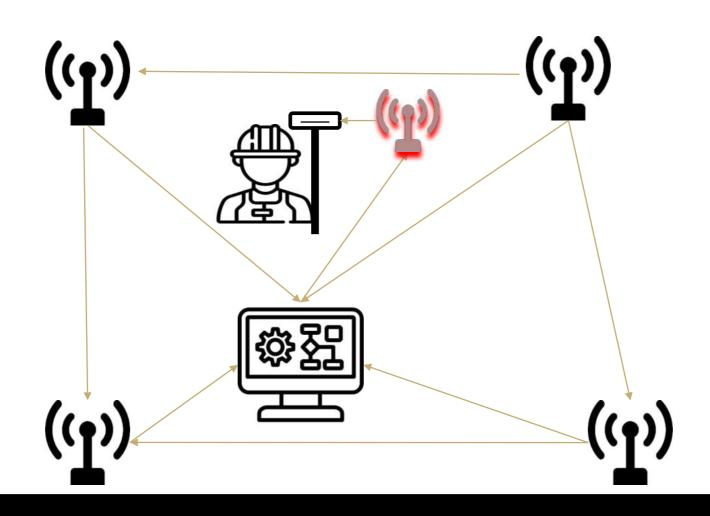




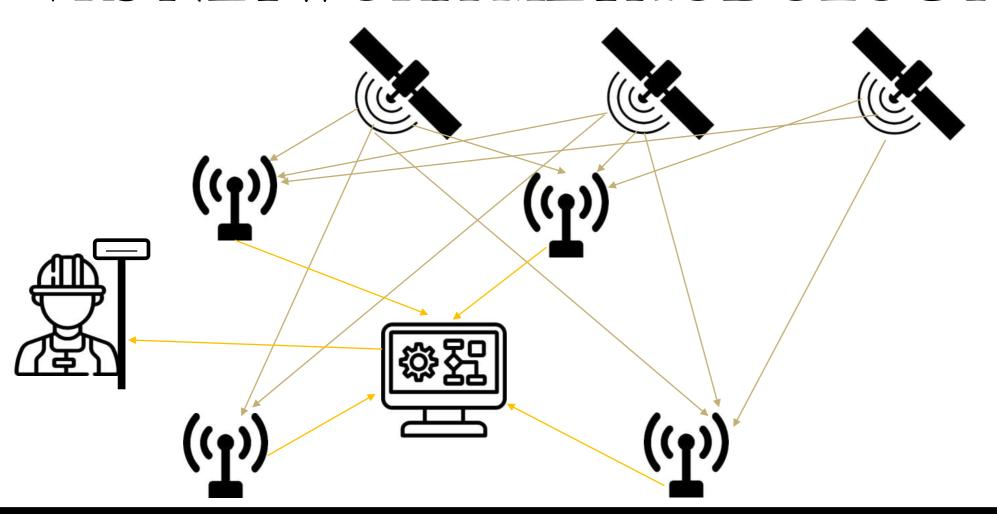
The VRS Networks

- How do you define your subject?
- What is it all about?
- Make sure your audience has a shared understanding of your subject matter.

VRS NETWORK METHODOLOGY



VRS NETWORK METHODOLOGY



ALTERNATIVES?

VRS BASED SOLUTION

Land RTK

Drones

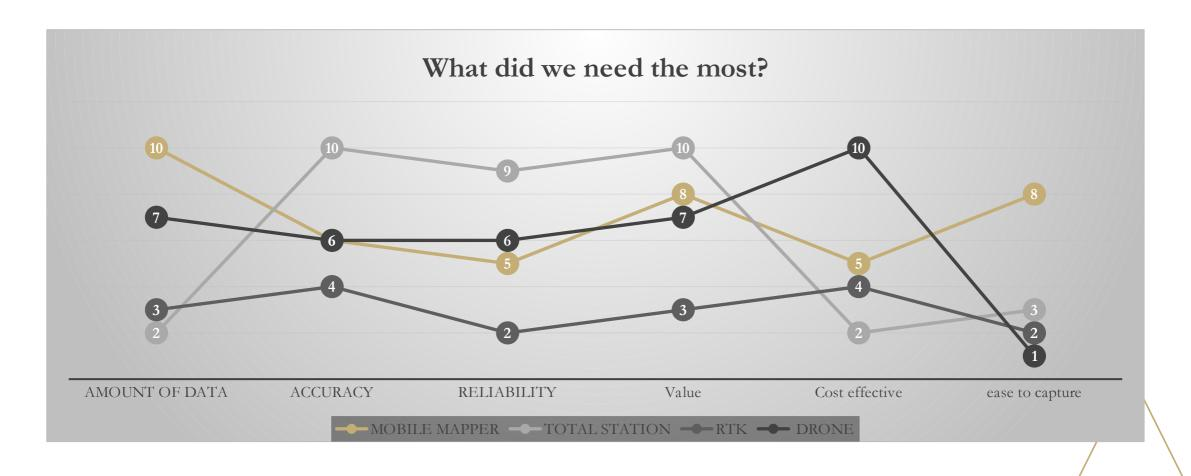
Mobile MAPPER

NOT VRS BASED

TOTAL/MULTI STATION

LASER SCANNER

RESULTS & FINDINGS






Accurate 3d point clouds & smart cities.



A foundation for a digital twin!

A city scale accurate GIS data

NABLUS RD



HATEM A-TAWI St




ALI IBN ABU TALEB St



HA-NEVI'IM St



Common autonomous live Data for smart cities





Electricity

Parking Spots







Smart city trash bins



