





Existing Land Tenure Systems

- Sort of Feudal
- · Chiefly system
- Birthright
- Custom no written records
- No transfer
- Western "ownership"



Land Surveying Rules & Regulations (New Zealand) • Surveyors Act 1966 • Survey Act 1986 • Cadetship Otago 1963 • 4-year Bachelor of Surveying • Technician course at Unitech • NZIS = 1200 members • Institute of Cadastral Surveyors = 20

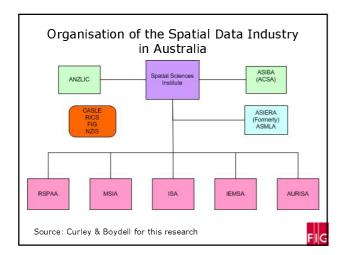
Land Surveying Rules & Regulations (Australia) • Colonisation 1788

- Indigenous rights not recognised until 1993
- Initially deeds based
- 1858 Torrens system in SA
- 1874 All States adopt Torrens
- ISA = 3,600 members
- AIS, AIQS, API

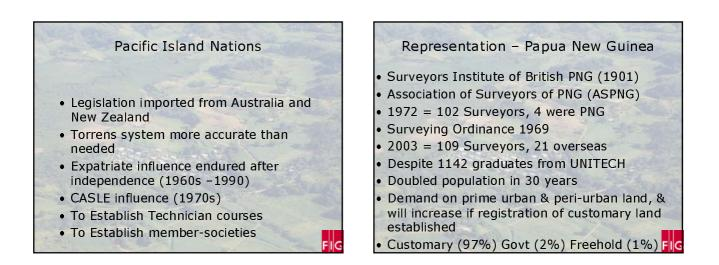
Land Surveying Rules & Regulations

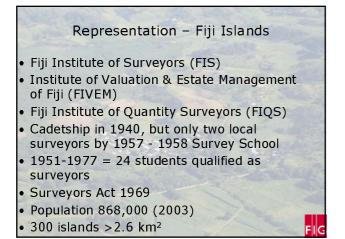
- Initially profession responsible for education (like NZ)
- Now based in 9 Universities
- 4-year Bachelor Degree in geomatics, surveying, cartography, spatial sciences
- 1022 spatial information students (1999) -yet still a shortage of surveyors
- Establishment of Spatial Science Institute
- ASIBA, ANZLIC, ASIERA
- Role of CASLE, FIG, RICS?

:110





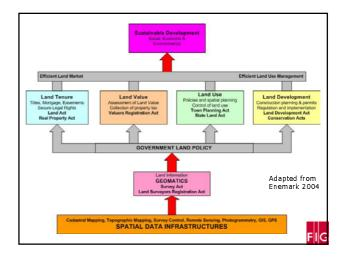


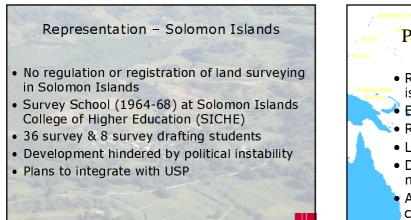


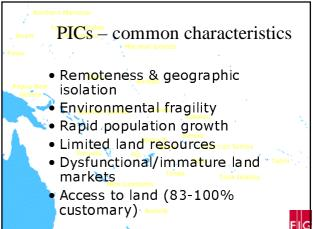


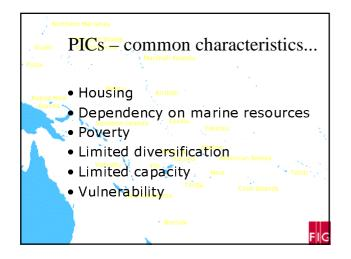


- Land tenure, Land Value, Land Use & Land Development
- Real Estate, Land Use Planning & Geomatics









	the second second second	-	Bendiningst	- Courteiro
	Country	Land Area	200nm EEZ	ng Countries
Pala Par	Federated States Iam of Micronesia	km²	in km²	Source: UNCLOS
	Cook Islands	Marshall 1240	3,250,000	
	Fiji Islands	18,270	1,135,000	
	Kiribati _{Nauru}	Kiribat 811	1,000,000	
	Marshall Islands	181	- 19	
	Nauru 🔪 Solomon Isla	nds Tuva <mark>2:1</mark>	431,746	
	Niue 💦 🕺	260	400,000	
	Samoa	2,934	Samoa 96,000	
	Solomon I <mark>slands</mark>	128,450	1,500,000	
	Tokelau 💦 🔪	10	ja Cook Island	
	Tonga New	Caledonia 748	600,000	
	Tuvalu	26	1,000,000	
	Vanuatu	12,200	870,000	FIC
FIIG				

Finding a way forward

- Regulation, Registration and Representation only in Fiji & PNG
- Other PICs introducing legislation for registration without representation
- Land tenure & land policy issues donors & member governments forgotten to bring land surveyors into 'development'
- CASLE 1973 identified need for a South Pacific professional body
- Need international NGO support of FIG to assist in evolution of profession

FIG

