





Typical land mines and unexploded ordinance supplied by China, Russia, the USA and others


















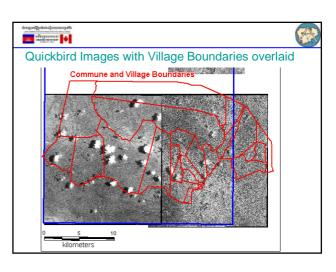
Existing aerial photography was initially used as a photo base to locate property boundaries. This proved unsuccessful as many roads were relocated due to mines.

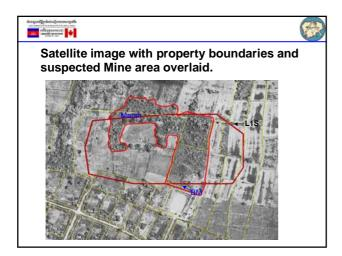

















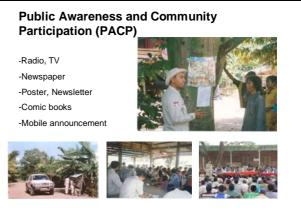
Content of the Course

- Demarcation
- · Land Survey
- Adjudication and Public Display
- Mine detection
- First Aid, Victim Evacuation
- Documentation
- Data and Information Management System
- Legal Framework
- Dispute Resolution
- Gender Sensitivity

Mine detection training using electronic locator.









• Work with the local village chiefs to define village and commune boundaries.







Confirming suspected mine area and parcel boundary with the owner before entering land and clearing.













