3rd FIG Regional Conference 2004 in Asia and the Pacific Surveying the future - Contributions to Economic, Environmental and Social Development







Conference Summary and the Jakarta Statement

Holger MAGEL

President of FIG



3rd FIG Regional Conference 2004 An Inspiring Event and Start Up





- <u>Thanks</u> to the Indonesian hosts (ISI and Bakosurtanal and the LOC)
- <u>Thanks</u> to exhibitors and sponsors
- Thanks to Hotel JW Marriott and PURITUR
- Thanks to Governor of Jakarta
- Thanks to speakers and chairpersons
- <u>Thanks</u> to participants and delegates
- <u>Thanks</u> to FIG Office and FIG Commissions
- Respect to activities in the field of surveying and geodesy in the region Asia/Pacific in general
- Respect to Indonesian surveyors in particular

Motto of the 3rd Regional Conference








Surveying the Future -

Contributions to Economic, Environmental and Social Development



Statistics of the Conference







- More than 350 participants coming from 33 countries
- 5 plenary sessions
- 25 technical sessions
- More than 100 papers
- Outstanding participation of Indonesian geodesists and surveyors
- 6 internal meetings (Council, ACCO, Commissions, Workgroups)
- PCGIAP and ASEANFLAG as representative and professional voice of the region
- IAG, ISM and ICA represented sister organisations

About FIG's Mission in 21st Century







- Is FIG on the track?
 - mid-term review / SWOT Analysis
- What are surveyor's visions to build a better world?
- Was the Jakarta Conference a milestone confirming FIG being "mother of surveying and surveyors"?
- What are our contributions to improve FIG in all regions of the world?
- Do surveyors face all needs of society?

Challenges of Surveyors in Indonesia and Asia Pacific Region






- Looking outward and inward ("glocalization")
- Increased leadership and membership within FIG
 - o Incoming Comm. 8 chair is a representative of Oceania
 - New ACCO representative to the Council from Australia
 - New member association from the region (Brunei Darussalam, United Arab Emirates)
 - New academic (ITB) from the region

Challenges of Surveyors in Indonesia and Asia Pacific Region





Urban and rural focus
 ("Marrakech Declaration")



- Civil Society and Good Governance
 - Democracy, decentralisation, devolution, "Institutional Landscape", . . .
- Land, coastal zone and marine management
 - o 17.000 islands, 81.000 km coast line

Land, Coastal Zone & Marine Management







- Land administration is of high priority
 - o WB-projects in the region; FIG starts a new partnership with WB
 - o Positive progress of land registration considering also customary rights
 - Land titling must be embedded in a wider context
 - Multidisciplinary approach is needed
- On-line Mapping on the road
- Development of spatial data infrastructure has high priority for land, coastal zones and marine management
- Surveyors have to strengthen their skills in spatial planning which is community and capacity based. It has a people focus and is a junction between technology, methodology, people and location.
- Closer cooperation of FIG COM 4 with COM 3, 7 and 8
- FIG strengthens its engagement in marine cadastre in the region (PCGIAP/FIG resolution in Kuala Lumpur, 2004)


Challenges of Surveyors in Indonesia and Asia Pacific Region





Natural resource management and protection of

biodiversity





 Increased presence of FIG and its members in the region (SEASC in Brunei in Nov. 2005 and FIG WW in Hong Kong, China in 2007)

Challenges for Surveyors in Indonesia and Asia Pacific Region





- Disaster prevention and risk management
 - o "Ring of fire", earthquakes, land slides, flooding ...
- Interdisciplinary approach and cooperation
 - FIG (Com.5) and IAG (Com4) are strengthening their geodetic engagement (basic geodetic infrastructure) and inputs into the region (partnership with PCGIAP,...)
- Visible contributions to economic development (no investments without secure tenure)
- Lessons learnt from developed countries (+ and -)
- Surveying as "first choice for students"
- Need for scientific and professional education & knowledge in surveying and geodesy

Challenges for Surveyors in Indonesia and Asia Pacific Region





- Capacity building and CPD
 - Links between education, research and practical work
 must be strengthened on a local, regional and global level

Further discussion on accreditation system guided and

endorsed by FIG and IAG

Measurement Spatial Data Management

Management

Professional competence

CPD

 Better reputation of surveyors in politics & public life

3rd FIG Regional Conference: "Jakarta Statement"





About Conference's Motto "surveying the future:

Don't ask "What will come?" Ask on the contrary "What could we do, to possibly make the world a little better" Sir Karl Popper, 1991

It is all about Sustainable Development . . .

The Asia and the Pacific Region faces many exciting challenges in the fields of political, economic, environmental and social development. On the occasion of the 3rd FIG Regional Conference for Asia and the Pacific "Surveying the Future – Contributions to Economic, Environmental and Social Development" (Jakarta, October 3-7, 2004) the International Federation of Surveyors and its international and national partners believe that a well-balanced sustainable development in urban and rural areas is the key factor for a prosperous future and for just human living conditions for all people in these countries and societies.

Holger MAGEL: Conference Summary and Jakarta Statement, 3rd FIG RC, Jakarta 2004

3rd FIG Regional Conference: "Jakarta Statement"







Surveyors can in a manifold way contribute to a more sustainable development from establishing a basic geodetic framework to monitoring measurements in risk areas, starting from cadastre, titling, valuation, spatial data infrastructure and planning to comprehensive land management in urban, rural, coastal and marine zones.

Surveyors request policy makers and society to better recognise the indispensable role of surveyors as part and partner of a emerging civil society and nation building.

Surveyors demand policy makers to provide appropriate educational and professional frameworks and recognition.

FIG as the leading global umbrella organisation of surveyors feels deeply committed to the Asian and Pacific region and is committed to further strengthen the profession in this important part of our one world.







Good Bye and See You in

Selamat Jalan dan Bertemu lagi di

مع السلامه ونراكم في

Cairo (FIG-Working Week - April 2005)



